AGENDA SUPPLEMENT (1)

Meeting: Southern Area Planning Committee

Place: The Guildhall, Market Place, Salisbury, Wiltshire, SP1 1JH

Date: Thursday 11 November 2021

Time: 3.00 pm

The Agenda for the above meeting was published on 1 November 2021. Additional documents are now available and are attached to this Agenda Supplement.

Please direct any enquiries on this Agenda to Lisa Alexander, of Democratic Services, County Hall, Bythesea Road, Trowbridge, direct line (01722) 434560 or email <u>lisa.alexander@wiltshire.gov.uk</u>

Press enquiries to Communications on direct lines (01225)713114/713115.

This Agenda and all the documents referred to within it are available on the Council's website at <u>www.wiltshire.gov.uk</u>

Committee Presentation Slides (Pages 3 - 38)

7b Late Correspondence - APPLICATION NUMBER: PL/2021/07309 -Land adjacent, Holy Trinity, Dean Road, East Grimstead (Pages 39 - 40)

DATE OF PUBLICATION: 8 November 2021

This page is intentionally left blank



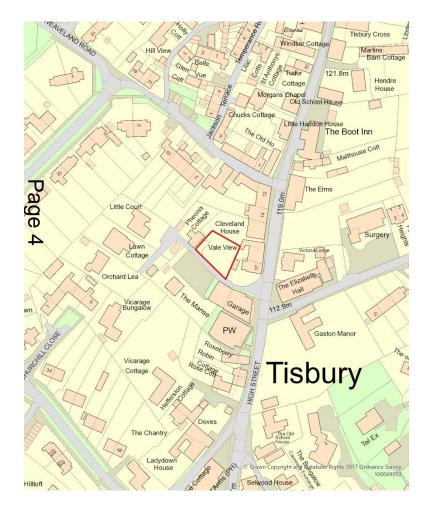
Southern Area Planning Committee

11th November 2021

7a) 19/11282/FUL - Land at Cleveland House, High Street, Tisbury, SP3 6HF

Carry out alterations to existing access, erect single storey dwelling and provision of parking to serve new and existing properties.

Recommendation: Approve subject to conditions





Site Location Plan

Aerial Photography

Photograph – taken from southeast of the lane facing north/northwest towards the site











Photograph –from within the site facing east towards 17/17B High Street


Cleveland House







Photograph – from within the site facing northwest





Photograph – from Phoenix Cottage facing southeast into the site





Views of access onto High Street







Photos supplied by Cllr Errington – Various photos across the site from adjacent properties



Views west from 17 High Street balcony





Street second floor



View from second floor bedroom 17 High Street

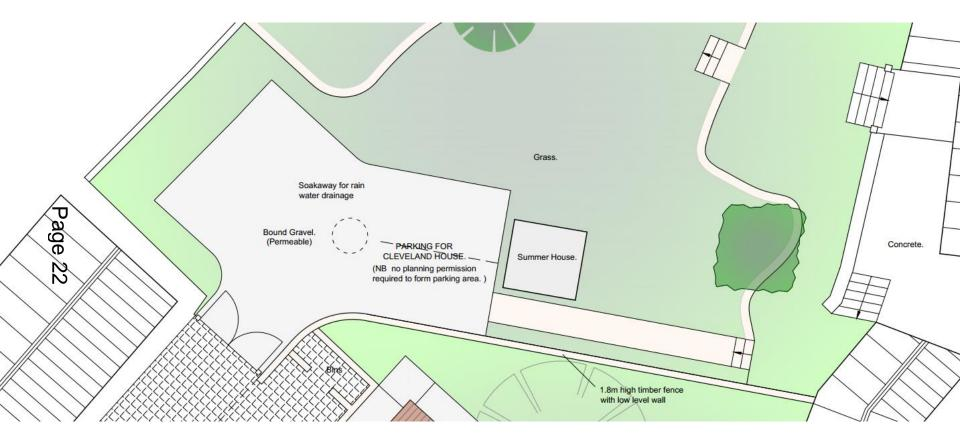
View from Pheonix Cottage first floor



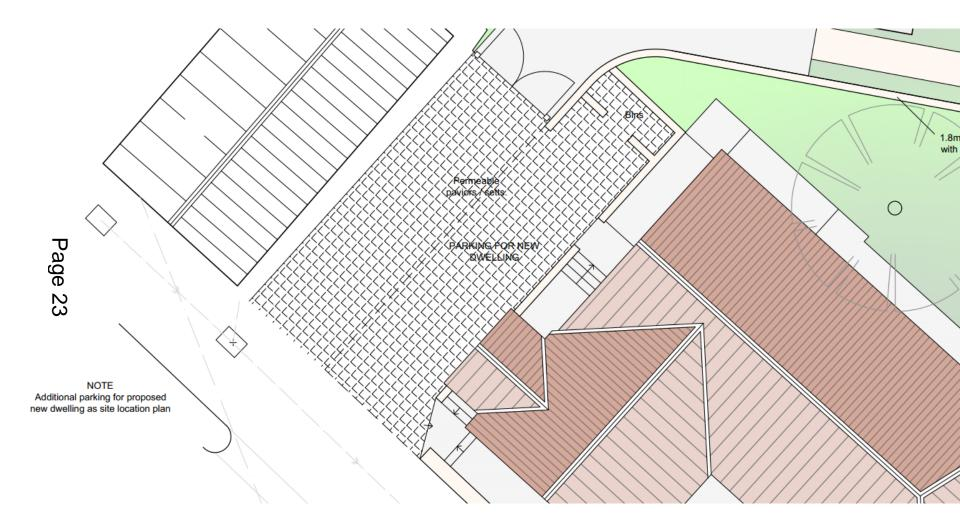


Page 21

Details of parking and turning area



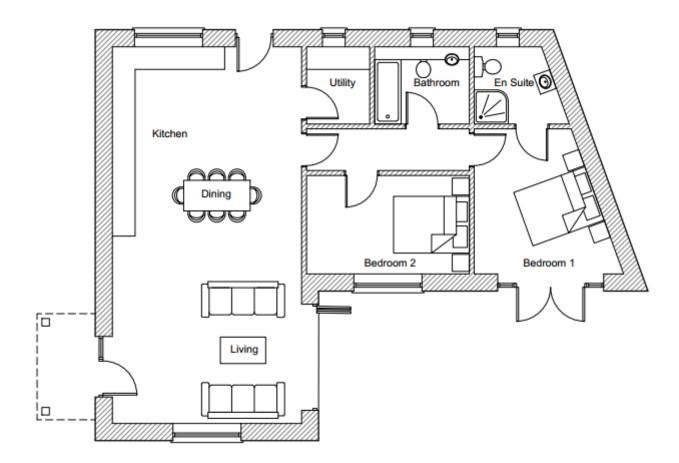
Details of parking area



Elevations



Floor Plan



Floor Plan

Street Section



7b) PL/2021/07309 - Land adjacent Holy Trinity, Dean Road, East Grimstead, Salisbury SP5 3SB

Change of use from agriculture to dog exercise grounds **Recommendation: Approve subject to conditions**





Site Location Plan

Aerial Photography

Photograph – taken from the north end of restricted byway facing south (location of the site entrance blue arrow)








Photograph – from the restricted byway facing the entrance gates



Photograph – from the entrance gates facing the enclosed dog exercise field





Photograph – from within the site facing east



Photograph of the site from the Railway Bridge facing north/northwest

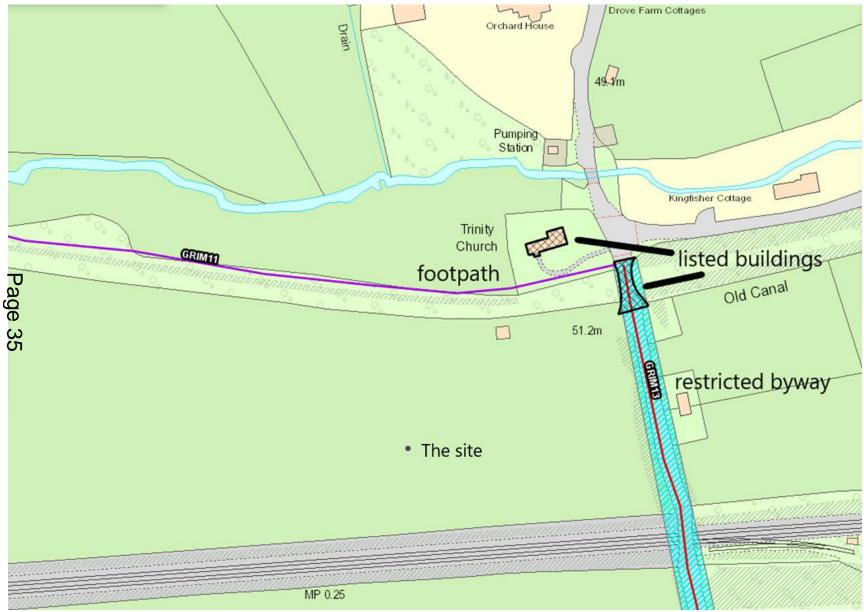


Photograph of the site from the Railway Bridge facing west/northwest

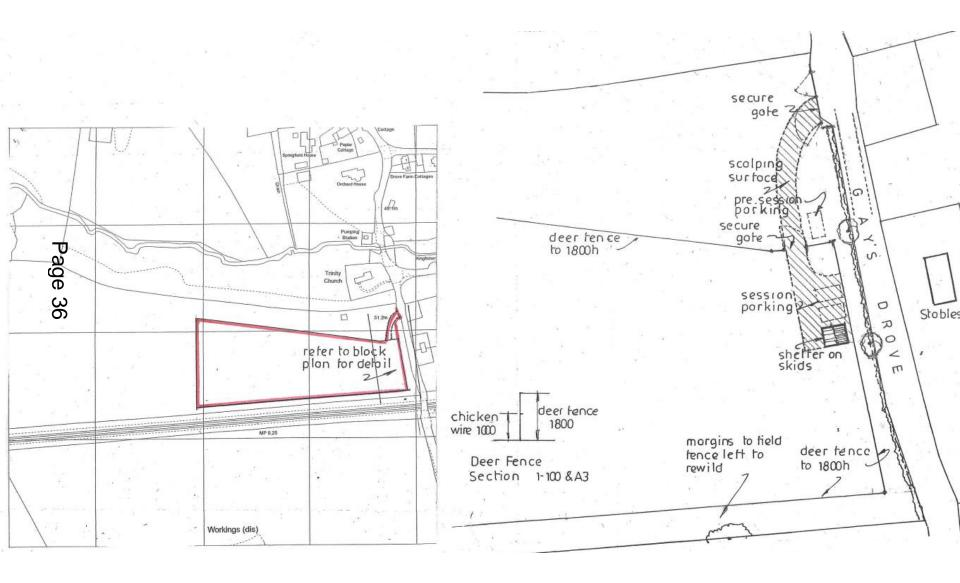




Site Constraints



Location and Site Plan





Southern Area Planning Committee

11th November 2021

This page is intentionally left blank

8th November 2021

Late Correspondence

Agenda Item 7b Application No. PL/2021/07309 Land adjacent Holy Trinity, Dean Road, East Grimstead, Salisbury, SP5 3SB

Amendment to Conditions 02 and 03

2 Within 3 calendar months of the date of this decision notice, a noise management and traffic management plan shall be submitted for approval to the Local Planning Authority. The approved noise management and traffic management plan shall be maintained in accordance with the approved details at all times thereafter.

REASON: In the interests of highway safety and to ensure the creation/retention of an environment free from intrusive levels of noise and activity in the interests of the amenity of the area.

3 There shall be no operational use of the dog exercise field outside the hours of 07:00am to 20:00pm between April and September, and outside the hours of 08:00am to 16:00pm between October and March.

REASON: In the interests of the amenity of the area and to protect the living conditions of nearby residents.

Additional informative

The site is accessed by a very short section of restricted byway (GRIM13) and in order to drive a vehicle along here, vehicular users of the restricted byway would require a demonstrable private right of vehicular access. Without this private right vehicular users of the restricted byway would be committing an offence under Section 34 of the Road Traffic Act 1988. The granting of planning permission does not give vehicular right of access over the path and vehicular users of the restricted byway should ensure they have a right of access.

This page is intentionally left blank